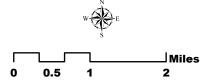




Township of Washington Morris County, New Jersey



Legend

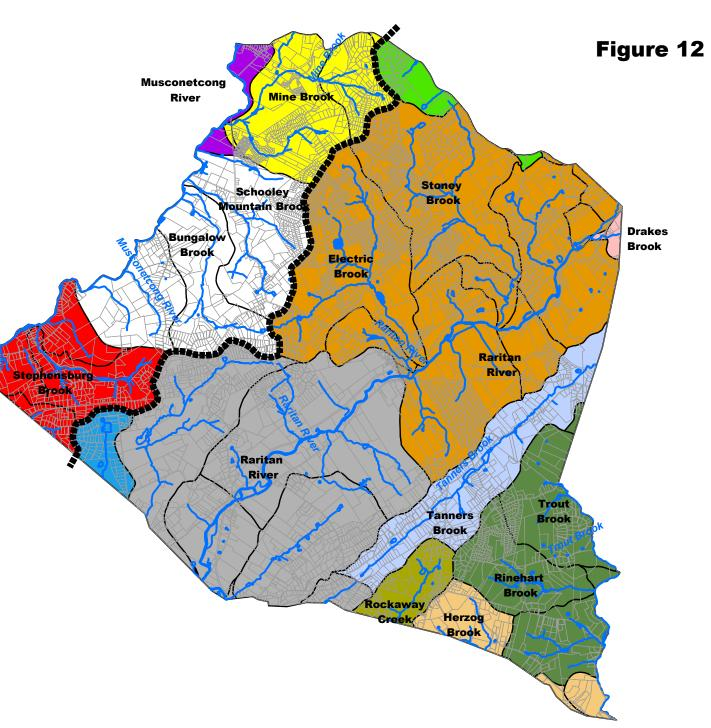
Streams and Rivers

Mu Major Drainage Basin Divide

Washington Township Master Plan Adopted December 2003

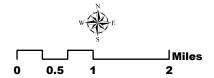
Data Sources: Morris County Planning and Development NJDEP - April 2000





Wetland Types

Township of Washington Morris County, New Jersey



Legend



Coniferous Wooded Wetlands

Deciduous Wooded Wetlands

Deciduous Shrubby Wetlands

Successional Wetlands

Herbaceous Wetlands

Disturbed Wetlands

Managed Wetlands

Wetland Right of Way

Washington Township Master Plan Adopted December 2003

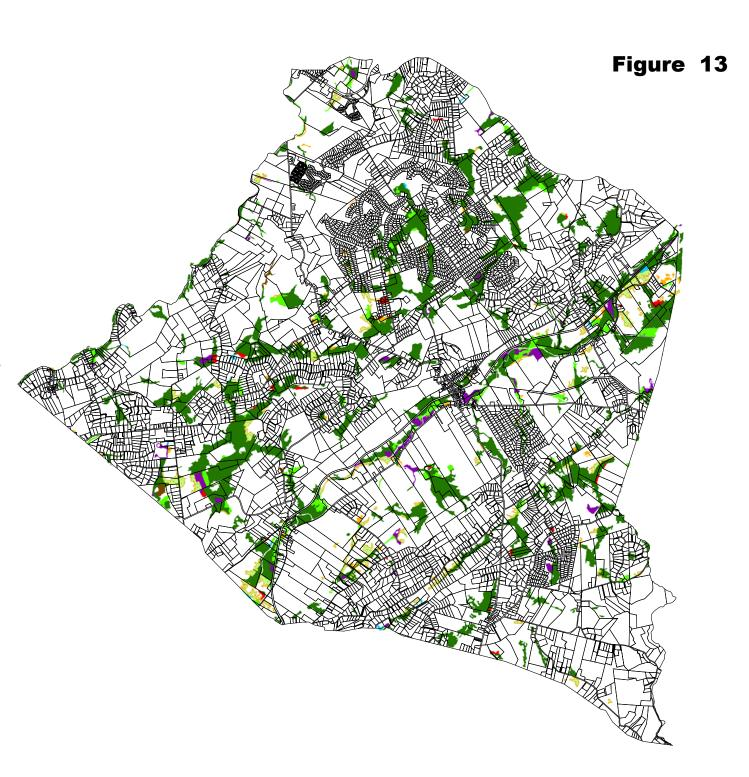
Data Sources:

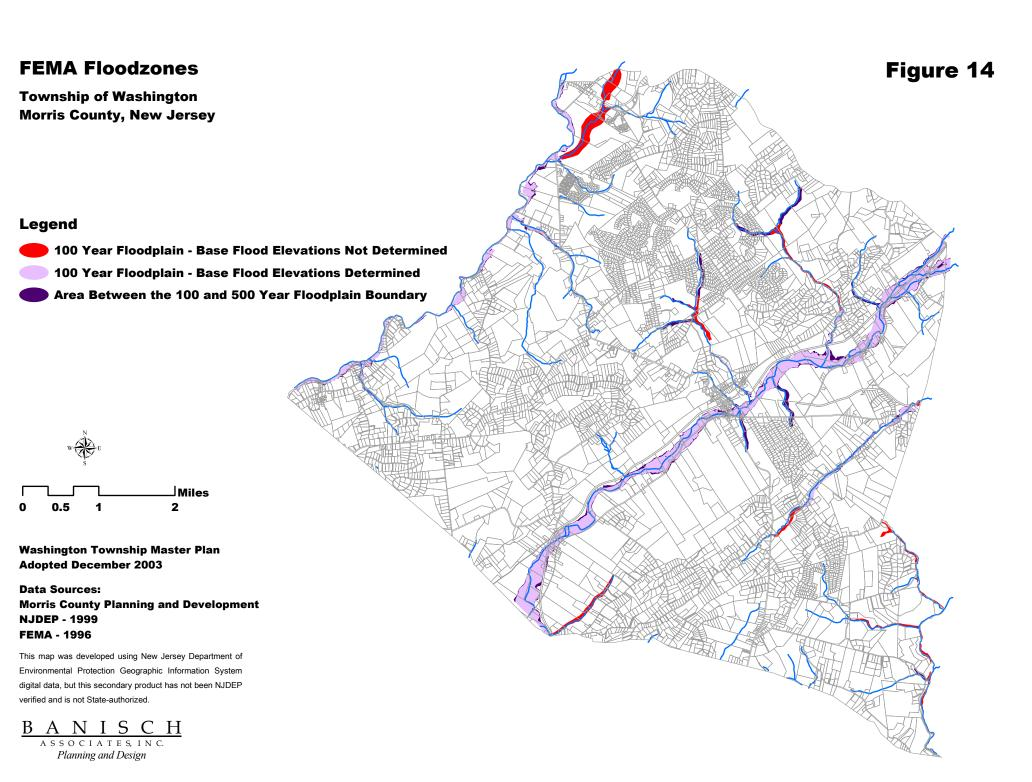
Morris County Planning and Development NJDEP - 1995 Land Use/Land Cover

This map was developed using New Jersey Department of Environmental Protection Geographic Information System digital data, but this secondary product has not been NJDEP verified and is not State-authorized.

B A N I S C H

Planning and Design





200 2000 006 Morris County, New Jersey **Township of Washington** 100 Foot Contour Steep Slopes 0.5 Legend

Slopes less than 15%

Slopes greater than 15% and less than 25%

Slopes greater than 25%

This map was developed using New Jersey Department of Environmental Protection Geographic Information System digital data, but this secondary product has not been NJDEP verified and is not State-authorized.

Data Sources:

Morris County Planning and Development

NJDEP 10M Elevation Grids, WMA's 1 and 8 - June 2002

ASSOCIATES, INC. Planning and Design

Washington Township Master Plan Adopted December 2003

0.5

Legend

1,206.6 Feet

224.6 Feet

This map was developed using New Jersey Department of Environmental Protection Geographic Information System digital data, but this secondary product has not been NJDEP verified and is not State-authorized.

NJDEP 10M Elevation Grids, WMA's 1 and 8 - June 2002

Morris County Planning and Development

Data Sources:

A S S O C I A T E S, I N C.
Planning and Design

Washington Township Master Plan Adopted December 2003 **Forested Areas - 1995**

Township of Washington Morris County, New Jersey

Legend

Brush Covered Field

Coniferous Forest

Coniferous Wooded Wetlands

Deciduous Forest

Deciduous Wooded Wetlands

Mixed Forest

Mixed Wooded Wetlands

Plantation



Miles 0 0.5 1 2

Washington Township Master Plan Adopted December 2003

Data Sources:

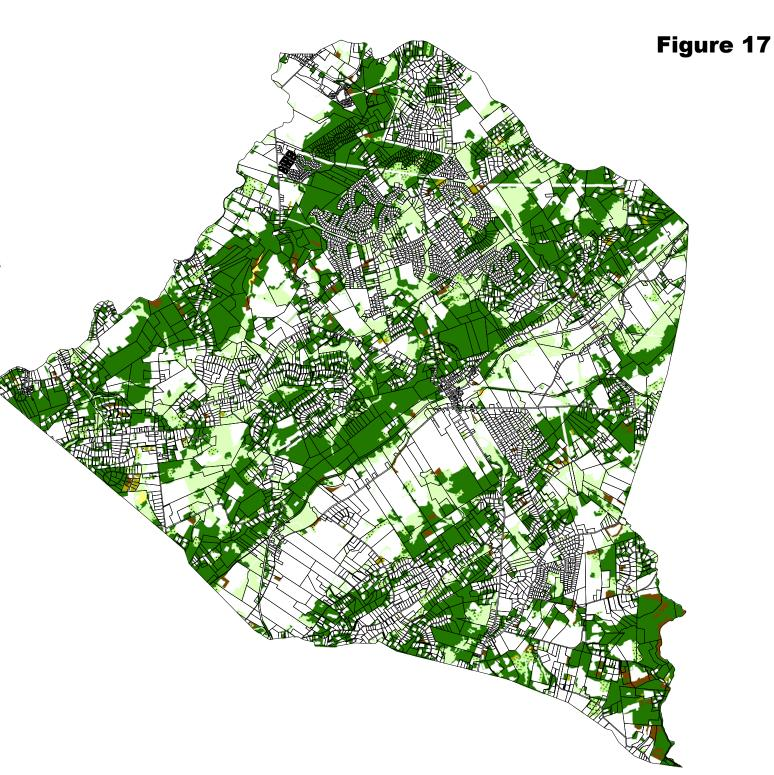
Morris County Planning and Development NJDEP - 1995 Land Use/Land Cover

This map was developed using New Jersey Department of Environmental Protection Geographic Information System digital data, but this secondary product has not been NJDEP verified and is not State-authorized.

B A N I S C H

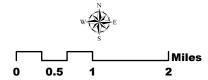
A S S O C I A T E S, I N C.

Planning and Design



Agricultural Lands - 1995

Township of Washington Morris County, New Jersey



Legend

Agricultural

Plantation

Brush Covered Field

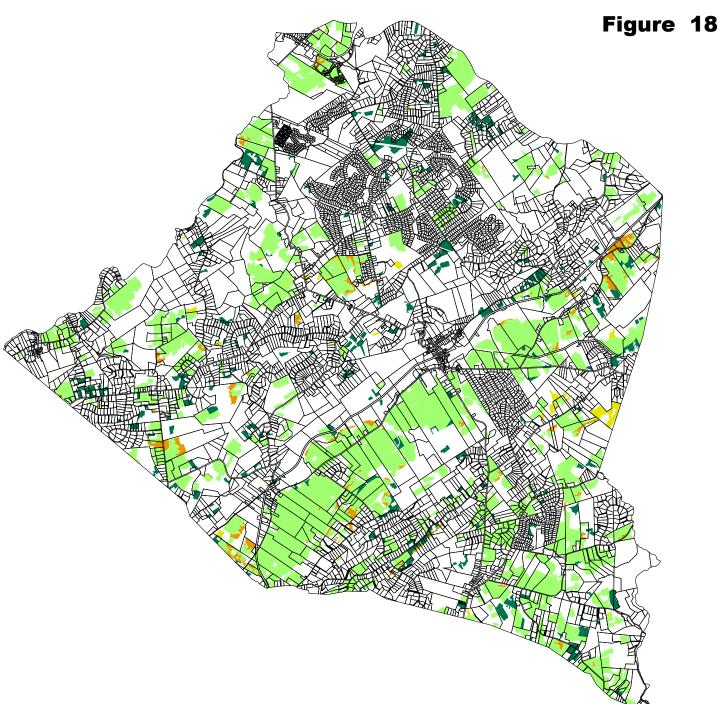
Agricultural Wetlands

Washington Township Master Plan Adopted December 2003

Data Sources:

Morris County Planning and Development NJDEP - 1995 Land Use/Land Cover





Critical Forest and Grassland Habitat Township of Washington Morris County, New Jersey

Disclaime

- These maps provide information regarding the location of areas identified to date by the New Jersey Department of Environmental Protection (DEP) as habitat for endangered or threatened wildlife species.
- DEP may identify additional endangered or threatened species habitat at any time if there is sufficient evidence that
 an area qualifies as threatened or endangered species habitat.
- DEP may determine that an area shown on the maps as threatened or endangered wildlife habitat is not suitable for
 use as habitat. In that case, the area will no longer be classified as endangered or threatened species habitat.
- The maps will be updated periodically to reflect additional areas identified as threatened or endangered wildlife
 habitat, and to remove areas determined to be no longer suitable habitat for endangered or threatened wildlife.
- These maps show only areas identified as suitable habitat for threatened or endangered animal species, not
 threatened or endangered plant species. The DEP's method for identifying threatened or endangered plant species
 habitat can be found in the Department's Freshwater Wetlands Technical Manual, available from the Department's
 Office of Maps and Publications at (609) 777-1038.

Any wetlands boundaries shown on these maps are approximate and are for guidance only. Therefore, these maps
are not an accurate indication of whether DEP will classify an area as exceptional resource value wetland under the
DEP's freshwater wetlands rules. To obtain a determination of whether or where wetlands are located on a property
and the resource value classification of a wetland, contact the DEP and apply for a letter of interpretation under the
freshwater wetlands rules, N.J.A.C. 7:7A-3.

Legend

Grassland Habitat

Rank 1 Grassland Habitat

Rank 3 Grassland Habitat

Rank 4 Grassland Habitat

Rank 5 Grassland Habitat

Forest Habitat

Rank 1 Forest Habitat

Rank 3 Forest Habitat

Rank 4 Forest Habitat

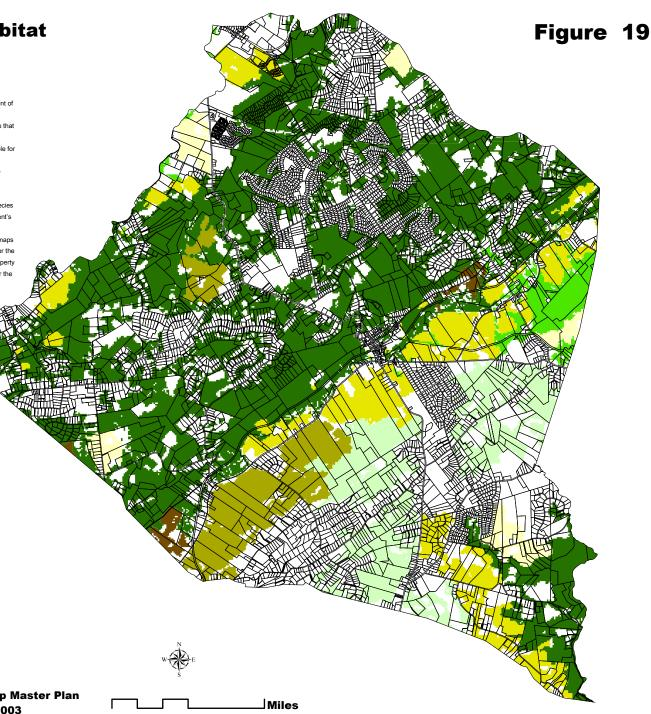
This map was developed using New Jersey Department of Environmental Protection Geographic Information System digital data, but this secondary product has not been NJDEP verified and is not State-authorized.

Data Sources:

Morris County Planning and Development
NJDEP ENSP Landscape Project - October 2001



Washington Township Master Plan Adopted December 2003



Critical Emergent and Forested Wetland Habitat Figure 20 **Township of Washington Morris County, New Jersey** These maps provide information regarding the location of areas identified to date by the New Jersey Department of Environmental Protection (DEP) as habitat for endangered or threatened wildlife species. DEP may identify additional endangered or threatened species habitat at any time if there is sufficient evidence that an area qualifies as threatened or endangered species habitat DEP may determine that an area shown on the maps as threatened or endangered wildlife habitat is not suitable for use as habitat. In that case, the area will no longer be classified as endangered or threatened species habitat. The maps will be updated periodically to reflect additional areas identified as threatened or endangered wildlife habitat, and to remove areas determined to be no longer suitable habitat for endangered or threatened wildlife These maps show only areas identified as suitable habitat for threatened or endangered animal species, not threatened or endangered plant species. The DEP's method for identifying threatened or endangered plant species habitat can be found in the Department's Freshwater Wetlands Technical Manual, available from the Department's Office of Maps and Publications at (609) 777-1038. Any wetlands boundaries shown on these maps are approximate and are for guidance only. Therefore, these maps are not an accurate indication of whether DEP will classify an area as exceptional resource value wetland under the DEP's freshwater wetlands rules. To obtain a determination of whether or where wetlands are located on a property and the resource value classification of a wetland, contact the DEP and apply for a letter of interpretation under the freshwater wetlands rules, N.J.A.C. 7:7A-3. Legend Forested Wetland Habitat Rank 1 Habitat Rank 3 Habitat Rank 5 Habitat **Emergent Habitat** Rank 1 Habitat Rank 3 Habitat Rank 5 Habitat **Washington Township Master Plan Adopted December 2003 Data Sources: Morris County Planning and Development NJDEP ENSP Landscapes Project - October 2001** This map was developed using New Jersey Department of Environmental Protection Geographic Information System digital data, but

Miles

B A N I S C H

A S S O C I A T E S, I N C.

Planning and Design

verified and is not State-authorized.

this secondary product has not been NJDEP

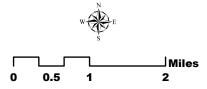
Known Groundwater Contamination Figure 21 **Township of Washington Morris County, New Jersey ∐Miles** Combe Fill South Landfill Legend **Extent of Known Groundwater Contamination Washington Township Master Plan Adopted December 2003 Data Sources: Morris County Planning and Development NJDEP - December 2001**

Cleaveland Industrial



Known Contaminated Sites

Township of Washington Morris County, New Jersey



Legend



Known Contaminated Sites

Washington Township Master Plan Adopted December 2003

Data Sources: Morris County Planning and Development NJDEP - May 2002



